

# SEA & HRA Screening Report for the Kelbrook and Sough Neigbourhood Development Plan

#### 1. Introduction

- 1.1 This screening report is used to determine whether or not the content of the Kelbrook and Sough Neighbourhood Plan (KSNP) requires a Strategic Environmental Assessment (SEA) in accordance with the European Directive 2001/42/EC and associated Environmental Assessment of Plans and Programmes Regulations 2004. These require an SEA to be undertaken for:
  - i. Plans that are prepared for town and country planning or land use and which set the framework for future development consent of projects listed in the Environmental Impact Assessment (EIA) Directive; or
  - ii. Plans that have been determined to require an assessment under the Habitats Directive.
- 1.2 Plans that determine 'the use of a small area at local level' or which only propose 'minor modification to a plan' might be exempt if they are unlikely to have significant environmental effects. Neighbourhood Plans containing land allocations for development that are not included in the local authority's plan, are more likely to require an SEA. The main determining factor as to whether SEA is required for a Neighbourhood Plan is if it is likely to have a significant effect on the environment.
- 1.3 The final outcome of this assessment will subsequently inform what is submitted under Regulation 15 (1).
- 1.4 Section 2 of this report outlines the regulations that set the need for this screening exercise. Process and criteria of the assessment are set out in Section 3. A brief summary of the draft KSNP is provided in Section 4.
- 1.5 The screening assessment of the likely significant environmental effects of the KSNP is set out in Section 5 and the decision on the screening is provided in Section 6.

Page | 1 Submission V5 June 2022



#### 2. Legislative Background

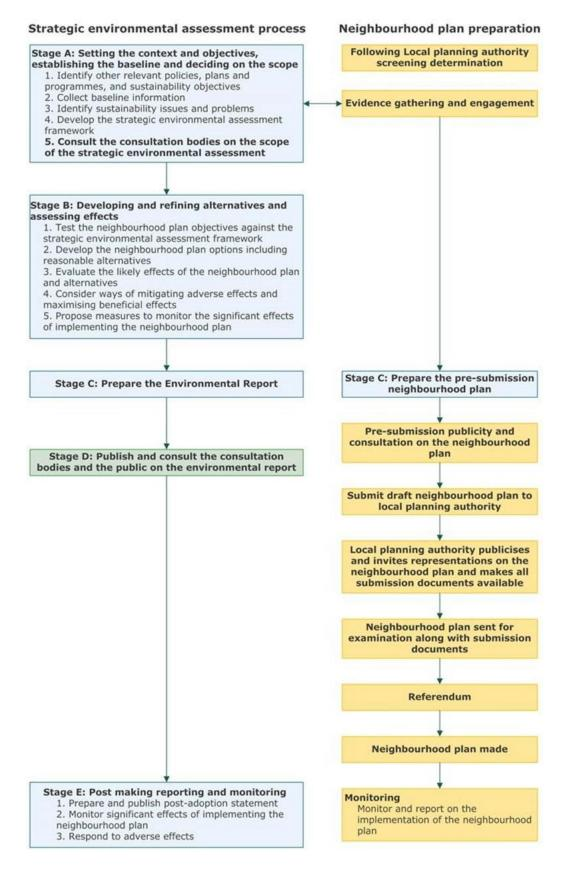
2.1 The basis for Strategic Environmental Assessment legislation is European Directive 2001/42/EC. This Directive was transposed into English law by the Environmental Assessment of Plans and Programmes Regulations 2004, or SEA Regulations. Regulation 9 sets out the process as follows:

"Determinations of the responsible authority.

- 9 (1) The responsible authority shall determine whether or not a plan, programme or modification of a description referred to in -
  - (a) paragraph (4)(a) and (b) of regulation 5;
  - (b) paragraph (6)(a) of that regulation; or
  - (c) paragraph (6)(b) of that regulation, is likely to have significant environmental effects.
  - (2) Before making a determination under paragraph (1) the responsible authority shall
    - (a) take into account the criteria specified in Schedule 1 to these Regulations; and
    - (b) consult the consultation bodies
  - (3) Where the responsible authority determines that the plan, programme or modification is unlikely to have significant environmental effects (and, accordingly, does not require an environmental assessment), it shall prepare a statement of its reasons for the determination.
- 2.2 The regulations define a responsible authority, in relation to a plan or programme, as being:
  - (a) the authority by which or on whose behalf it is prepared; and
  - (b) where, at any particular time, that authority ceases to be responsible, or solely responsible, for taking steps in relation to the plan or programme, the person who, at that time, is responsible (solely or jointly with the authority) for taking those steps;
- 2.3 The Government has stated that Sustainability Appraisals are not needed for Neighbourhood Plans (NPPG). It must however be demonstrated how the NP contributes to achievement of sustainable development in the area.
- 2.3 The diagram below shows the process to be followed relating the Strategic Environmental Assessment process to the Neighbourhood Planning process.

Page | 2 Submission V5 June 2022







- 2.5 For Neighbourhood Plans SEA screening is a two-stage process:
  - 1. Generic application of the SEA directive
  - 2. SEA Directive Article 3(5) Annex II Application of criteria for determining the likely significance of effects
- 2.6 This document contains two forms, in respect of stages 1 and 2 respectively:
  - Generic application of the SEA directive for SEA Screening Stage 1, the form considers Neighbourhood Plans generically against the SEA Assessment criteria specified in the national guidance "A Practical Guide to the Strategic Environmental Assessment Directive" (Figure 2), to determine whether each would require full SEA. Table 1 of this SA.
  - Where it is determined that there is potential for the KSNP to have a significant effect on the environment, then it is necessary to progress to Stage 2 in the SEA Screening process. This involves testing the relevant Neighbourhood Plan against the relevant criteria for determining the likely significance of environmental effects, as specified in SEA Directive Article 3(5) Annex II.

Page | 4 Submission V5 June 2022



#### 3. Overview of the Neighbourhood Plan

- 3.1 Kelbrook and Sough is a rural Parish high in the Lancashire Pennines near the Yorkshire border. It is primarily grazing farmland with two moors, Roger Moor and Kelbrook Moor and the two villages are located on the western edge of the Parish
- 3.2 The A56 and B6383 are the main vehicle routes that connect the rural villages. They travel through a network of high quality open spaces that consist of rolling landform and land cover. Travelling along these scenic routes of natural green open landscapes (corridors), it becomes obvious why these unspoilt natural surroundings are vitally important to the people who live in the area. This beautiful, tranquil, diverse and productive open countryside is fundamental to the quality of life. This includes the isolated settlements of 17th century farms, open rolling fields and land that demonstrates field patterns, with vast green flood plains rising to heather clad moorland. This diversity and space afford varied habitats of increasing biodiversity along ecological networks that are home to a wide range of species. Hedges, and stone walls mainly frame this vast beautiful open and undeveloped countryside to the borders of the A56 and B6383. It is little wonder that this open countryside attracts numerous tourists and visitors and is a recreational choice amongst ramblers and casual walkers.

#### 3.1 Vision

3.1.1 Based on engagement with the Community the Plan's vision for Kelbrook and Sough is:

A thriving farming community based around two unique historical villages, Kelbrook and Sough, with a superior quality of life that encourages a greater sense of community, promotes sustainable economic activity for current and future generations. Kelbrook and Sough Parish is situated on the Pennines watershed with land stocked with sheep and cattle. Future development should maintain the unique character of the Parish based on the historic nature of the housing and other buildings and meet the needs of residents at different stages of their lives through the adoption of appropriate building styles and green spaces. It will be important to protect the beautiful landscape and biodiversity that surrounds us and to ensure sustainable development enhances the environment.

#### 3.2 Objectives

3.2.1 To achieve this Vision, the following Objectives should be met:

Page | 5 Submission V5 June 2022



OBJ 1: To retain the historical look of Kelbrook village, maintain and enhance the physical character of the parish	Important village assets will be retained and enhanced through the use of character areas.
	To ensure that future housing maintains the look and characteristics of existing historic building through the use of stone and other specific building design.
OBJ 2: To minimise the impact of new development on the settlement areas and within the wider landscape that comprises the Parish	The NP will identify views that are important to preserve the environment, identify local green spaces and specify areas where wildlife diversity is important
	Protect natural existing ground water courses and their immediate surrounding vegetation in order to maintain essential ecosystem services, prevent water and soil pollution and to help retain the natural role in flood prevention provided by existing water courses.
OBJ 3: To protect local open and green spaces, in particular historic and valuable views, biodiversity,	The NP will identify the range of biodiversity and wildlife in the Parish.
wildlife and cultural heritage and the natural environment, both habitats and landscapes.	The NP will identify local green spaces and other areas that should be retained to preserve the environment, identify and specify areas where wildlife diversity is important
OBJ 4: To encourage tourism, leisure and small business enterprise within the Parish	The NP will encourage tourism and leisure through the creation of additional information identifying beautiful views, footpaths and accommodation. Small business enterprise will continue to be supported with a key requirement to improve internet access within the Parish.
OBJ 5: To provide homes that will meet the local need for housing.	Maintain a mix of house types as defined within the village character assessment.
	Integrate new housing into the Parish so that the current village and rural aesthetic and character is maintained.
	Potential sites to have been determined based on published criteria and policies within the NP
OBJ 6: To improve the infrastructure to support the Parish facilities	Reduce the negative impact of traffic and encourage safe walking and cycling.
	Retain bus services to reduce the requirement for residents to have a car
	Ensure that new development does not impact existing infrastructure services for current residents.
	Identify enhanced services such as internet access to ensure businesses can thrive.
OBJ 7: To support community services within the Parish	Ensure the key community services and facilities such as the Village Hall and church are maintained and supported



#### 3.3 Policies that relate to Environment and Habitats

#### POLICY - KS DEV 1 Protecting and Enhancing the Character of Kelbrook and Sough

All development must, by virtue of its design, siting, access, use, visual impact, layout, materials, height, scale and location, protect, enhance and respond positively to the character and heritage of the natural and built environment. To this end, all proposals will be considered against the Kelbrook and Sough Character Assessment or its successor and in the case that part or parts of the area are declared conservation areas in the future, any Conservation Area Appraisals that may be produced for the area.

In particular development should have regard to the following elements of character in the landscape, townscape and streetscape:

- The type and quality of materials Materials of local distinctiveness such as local stone and compatible brick should be used
- Level and fine grain of detail
- Scale and height of buildings in the area including number of storeys
- Plot widths
- Level of enclosure
- Specific details such as chimneys, doors and windows including the vertical orientation of windows
- Rhythms of building elements such as doors and windows established through repetition in the streetscape
- Lines established by buildings such as on roofs, eaves, levels of windows, boundaries and where buildings meet back of pavement
- Key views e.g. of Moors and fields and key buildings such as the church including views from and of the village and to and from the surrounding moors and fields
- The contribution that greenery can make to enhancing an area in particular creating a visual link to the Moors and fields beyond
- Quality of public realm
- Boundary Treatments such as walls, fences, hedgerows and Gates
- Layout including block structure, alleys, whether houses backing onto fields or other houses, open spaces and their relationship with buildings, gaps between buildings and natural surveillance.
- Impact on Landscape including the separations of settlements and biodiversity
- Provisions of adequate bin storage designed so as to enable bins to be kept out of sight
  of the street on non-collection days and are in keeping with the character of the area.

The Character Assessment should be referred to for further explanation of the above and when interpreting Part 1 policies ENV 1 and ENV2 with respect to character. With respect to biodiversity, Pendle Council's Green Infrastructure Strategy, 2019 and the Kelbrook and Sough Character Assessment should be used to help inform any green infrastructure proposals to meet Part 1 Policy ENV1 Protecting and Enhancing Our Natural and Historic Environments but these should be supplemented by more site-specific assessment.

Page | 7 Submission V5 June 2022



#### POLICY - KS DEV 2 Public Realm Improvements

Proposals for improvements to the public realm and environment including road, pavement, street furniture, squares, public gardens and other public areas as well as proposals which improve maintenance, cleaning, appearance, safety and/or condition will be supported provided they are in keeping with the character of the area as described in the Character Assessment.

#### POLICY - KS ENV 1 Green Infrastructure

Improvements to the green infrastructure of the Parish will be supported. The Kelbrook and Sough Character Assessment should be considered when determining planning applications and interpreting any relevant Local Plan Policy with respect to green infrastructure, in particular the sections on Landscape and Topography, Biodiversity and Green and Natural Features, General Patterns of Built Form and Open Space, Main Uses and Mix of Uses and Views and Vistas and Enclosure.

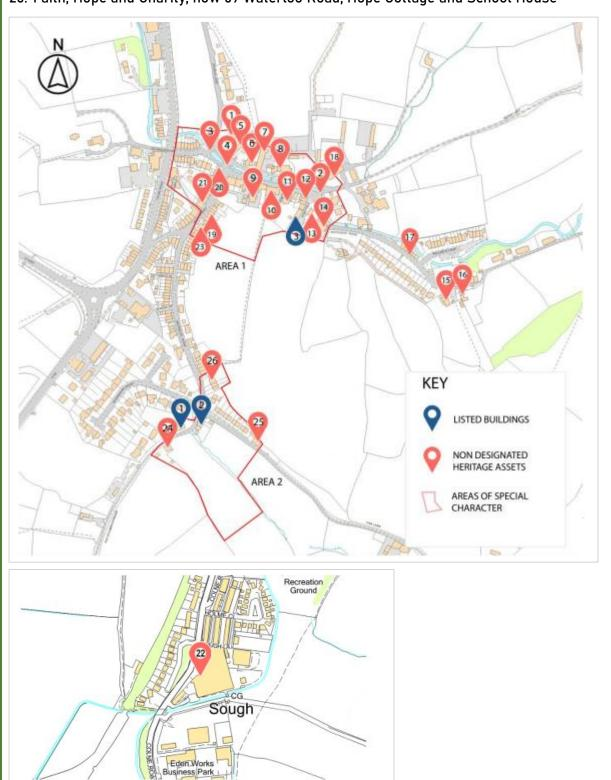
#### POLICY - KS HER 1 Non-designated Heritage Assets

- 1. The following should be regarded as Non-designated Heritage Assets and should be included on Pendle's emerging Local List:
- 1. St Mary the Virgin Church at Kelbrook
- 2. High Bridge, Dotcliffe Road
- 3. Vicarage Road Bridge
- 4. Low Bridge, Dotcliffe Road
- 5. Barn to side of St Mary's Church now incorporated into the Old Co-op dwelling
- 6. House adjacent to Brook Barn on Harden Road now two dwellings
- 7. Brook Farm Barn now Brook Farm Nursery
- 8. Farmhouse, Harden Road now several separate dwellings and offices
- 9. National School now The Village Hall
- 10. Farmhouse and Barn now Ewe Time Holiday Barn, 5A Dotcliffe Road
- 11. Dwellings on Low Fold now Croft House Cottage, Goose Cottage and Low Fold Cottage
- 12. Dwellings at High Fold now Numbers 2-8
- 13. Dwelling at High Fold now Numbers 7-9
- 14. Detached House at second bend on Dotcliffe Road
- 15. Terrace on Dotcliffe Lane now 61 63 Dotcliffe Road
- 16. Terrace on Dotcliffe Lane now 65-67 & 69 Dotcliffe Road
- 17. Mitchell's Place, 8 -10 Dotcliffe Road
- 18. Catgate now Catgate Farm
- 19. Terrace on Main Street now 9 19 Main Street
- 20. Barn at the end of Main Street now double garage for a bungalow on Vicarage Road
- 21. Barn to Kelbrook Farm now 18 & 20 Main Street

Page | 8 Submission V5 June 2022



- 22. Sough Mill
- 23. Kelbrook Pottery
- 24. Spring House
- 25. Close House now 20 Cob Lane
- 26. Faith, Hope and Charity, now 69 Waterloo Road, Hope Cottage and School House



Page | 9 Submission V5 June 2022



2. Proposals which affect the significance of Non-designated heritage assets will be determined by considering the extent to which the aspects of the asset which contribute to its significance are conserved or enhanced.

#### POLICY - KS HER 2 Historic Environment

Proposals affecting any part of the historic environment should be informed by an understanding of the site's context and heritage significance and proposals which impact, directly or indirectly, on a heritage asset or its setting, to be accompanied by a heritage statement which must

- a. Explain how the proposal has taken into account the significance of any designated or non-designated heritage assets
- b. Evaluate any effect that the proposal would have on the significance of a heritage asset, and support the proposal by:
  - i. Providing clear justification for any harm that would be caused
  - ii. Explaining how possible mitigation of any harm has been fully considered
  - iii. Identifying any public benefits that would arise. AND
- c. Demonstrate that the proposal has been informed by all available evidence

## POLICY - KS PATH Improvements to Existing Footpaths, Bridleways, Cycleways, and Rights of Way

The improvement of the network of footpaths bridleways and cycleways, (See Map in Evidence below) including signage and provision or upgrading of crossing points will be supported to improve the connections for residents to the village facilities and to the countryside. New developments should ensure preservation of parish footpaths, bridleways and open space. Cycle routes and footpaths should be incorporated in new developments and link into the wider network and looking to grow it significantly. The closure of a route will be resisted unless a satisfactory alternative route is provided.

#### POLICY - KS TOUR Tourist and Visitor Facilities

Proposals for Tourism Development in the Parish must be in a location, and of a design and scale, that is in keeping with the rural character of the settlement and the wider landscape setting and protects local landscape character as defined in the Kelbrook and Sough Character Assessment.

Page | 10 Submission V5 June 2022



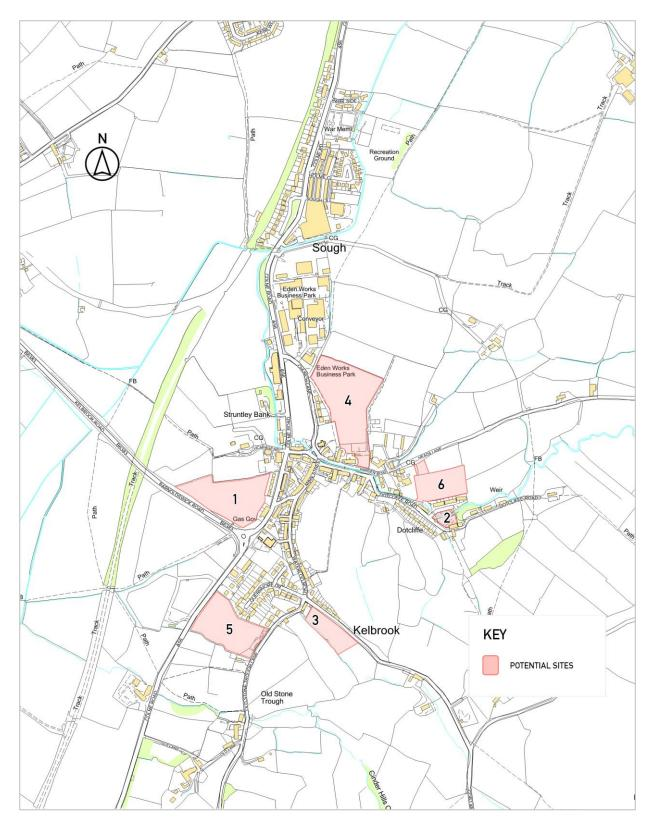
#### 3.4 Potential Sites for Assessment

- 3.4.1 A total of six (6) sites were assessed as part of the site allocation process (see table and map below).
- 3.4.2 The sites at Dotcliffe Yard (Policy KS HOU 1) and Cob Lane (Policy KS HOU 2) have been allocated for housing in the final version of the KSNP.

Map Ref	Site Ref	Location	Site area (hectares)	Current Land Use	Site Conditions	No. of houses	Comments
1	P068	Land at Barnoldswick Road/Colne Road, Barnoldswick Road, Kelbrook	2.00	Sheep grazing and hay making	Greenfield	64	Access from Barnoldswick Road already available
2	P183	Dotcliffe Yard, Dotcliffe Road, Kelbrook	0.23	Caravan storage	Brownfield	5-7	Site suitable for regeneration
3	P243	Land at Cob Lane, Kelbrook	1.02	Sheep grazing and haymaking	Greenfield	10	Access through village and impact on flooding
4	P282	Land to rear of Church Lane/Brook Farm, Kelbrook	2.65	Sheep grazing and hay making	Greenfield	83	Access away from centre of village
5	P004	Land South of Quernmore Drive - access via Old Stone Trough Lane	2.00	Horse grazing	Greenfield	30	Access could be created off A56
6	N/A	Land at Heads Lane	0.50	Sheep grazing and haymaking	Greenfield	15-20	Access off Heads Lane



June 2022





#### 4. Habitat Regulations Assessment (HRA)

- 4.1 Habitats Regulations Assessment (HRA) seeks to identify the 'likely significant effects' that development may have on a Natura 2000 or European Site, which includes Special Areas of Conservation (SACs), Special Protection Areas (SPAs) and RAMSAR sites.
- 4.2 This section considers the character of the European and Local Sites within, or in close proximity to, the neighbourhood area. It provides the baseline for the screening assessment process outlined in Chapter 5, which determines whether the plan proposals are likely to have a 'likely significant effect' on the integrity of these sites in terms of their nature conservation objectives.
- 4.3 Further information can be found the <u>Habitat Regulations Assessment</u> (2021), prepared for the Pendle Local Plan, and the <u>Pendle Biodiversity Audit</u> (2010).

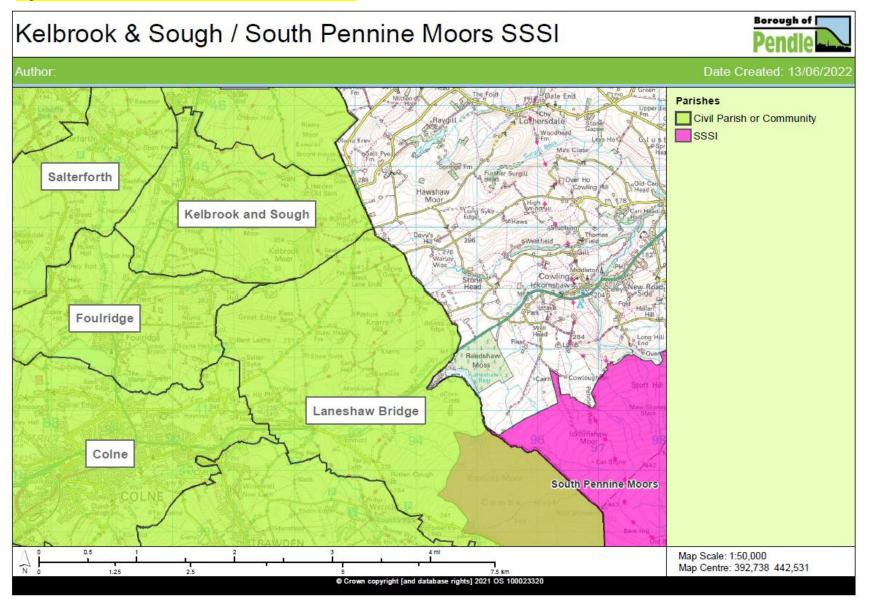
#### **European Sites**

- 4.4 The closest European Site to the neighbourhood area is the South Pennine Moors, to the south east (Figure 4.1). Only 9.1% of its full extent is within Pendle, where the boundaries of the candidate <a href="Special Area of Conservation">Special Area of Conservation</a> (SAC) and the <a href="Special Protection Area">Special Special Area of Conservation</a> (SAC) and the <a href="Special Pennine Moors">Special Special Special Scientific Interest (SSSI)</a>.
- 4.5 At its closest point the SSSI boundary is approximately 3.6 km from the boundary of the neighbourhood area and 5.6 km from the nearest built-up area, within the parish Kelbrook village.
- 4.6 Other European Sites within a 50km radius of the neighbourhood area are:
  - North Pennine Moors (16 km)
  - North Pennine Dales Meadows (20 km)
  - Bowland Fells (26 km)
  - Ribble and Alt estuaries (47 km)
- 4.7 Only those sites that have an element of connectivity (e.g. a river or stream) need to be taken in to account in this assessment. On this basis it has been concluded that no other European Sites will be affected by the proposals in the KSNP.

Page | 13 Submission V5 June 2022



Figure 4.1 South Pennine Moors in relation to Parish



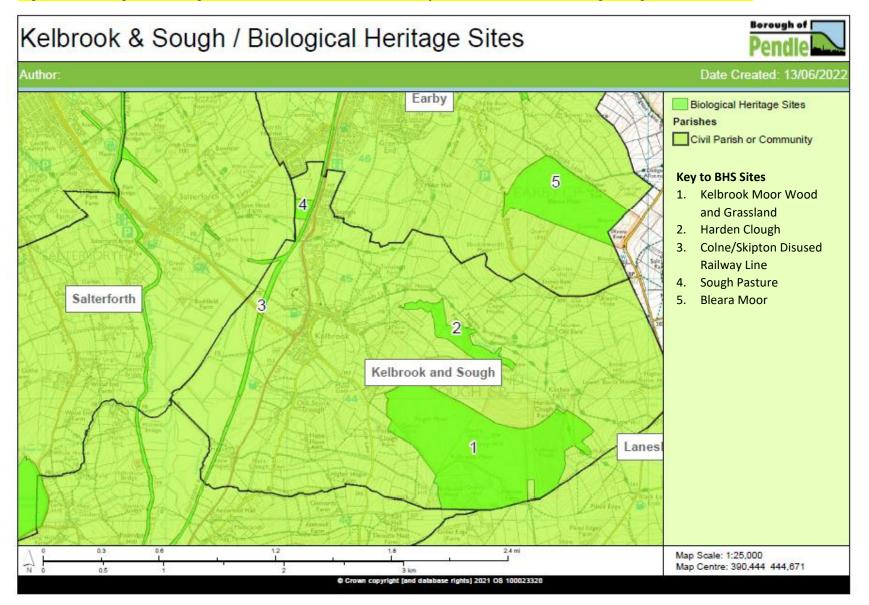


### Table 4.1 Summary of Biological Heritage Sites

Site Name / Parish	Grid Ref	Area (ha)	Brief Description	Guidelines for selection Priority Species / habitats
Colne to Skipton disused railway line Colne / Foulridge / Kelbrook & Sough / Earby	SD 899 491	6.35	An exceptionally diverse range of habitats including woodland and scrub; neutral, acidic and calcareous grassland; tall herb-fen and heather.	<ul> <li>Artificial habitats (Ar2)</li> <li>Flowering Plants and</li> <li>Ferns (Ff3) (Ff4)</li> </ul>
Harden Clough Kelbrook & Sough	SD 913 446	11.47	Comprising a mosaic of habitats including neutral grassland, acid grassland, flush communities, scrub and ancient semi-natural woodland situated along Harden Clough	<ul> <li>Habitat Mosaic (Hm3)</li> <li>Woodland and Scrub (Wd1)</li> <li>Grassland (Gr3)</li> </ul>
Kelbrook Moor Wood and Grassland Kelbrook & Sough	SD 915 435	103.16	An area of heather-clad moorland and adjacent clough supporting species-rich grassland, flushes and plantation woodland.	<ul><li>Heathland (He1)</li><li>Swamp and Fen (Fe2)</li><li>Grassland (Gr3)</li></ul>
Sough Pasture Kelbrook & Sough	SD 901 456	2.11	A pasture supporting species-rich neutral grassland situated immediately to the west of the disused Colne to Skipton railway line.	• Grassland (Gr3)
Bleara Moor Earby	SD 925 456	<mark>39.02</mark>	Moorland to the south east of Earby supporting heather-dominated vegetation.	• Heathland (He1)



Figure 4.2 Biological Heritage Sites within the and in the vicinity of the Kelbrook and Sough Neighbourhood Area





#### **Local Sites**

- 4.8 There are four Biological Heritage Sites (BHS) within the parish of Kelbrook and Sough.
  - Kelbrook Moor Wood and Grassland
  - Harden Clough
  - Colne/Skipton Disused Railway Line
  - Sough Pasture
- 4.9 A fifth BHS at Bleara Moor, lies 0.35 km north of the parish boundary.
- 4.10 These 'local wildlife sites' are designated by Lancashire County Council. Their key characteristics are identified in Table 4.1 and their location shown in Figure 4.2 sites

#### **Conclusion**

- 4.11 There are five European Sites within a 50 kilometre radius of the neighbourhood area. Only the South Pennine Moors SPA and SAC, which is just 3.6 km to the south-east of the neighbourhood area, needs to be considered as part of the HRA screening process.
- 4.12 The information in Chapter 4 and Appendix 3 sets out the key features and conservation objectives for the South Pennine Moors.
- 4.13 Appendix 3 considers whether the KSNP in isolation, or in combination with other plans and projects, has the potential to have a likely significant effect on the site.
- 4.14 Following analysis of the evidence that is readily available, and applying a cautionary principle, it is concluded that the KSNP will not result in any likely significant effects on the integrity or management objectives of the South Pennine Moors SPA or SAC. As such a full Appropriate Assessment is not required.



### 5. Screening Assessment Process

# 5.1 SEA Screening Stage 1: Application of SEA Directive in the case of Neighbourhood Plans

	SEA Assessment Criteria	Commentary	N'hood Plan Outcome (Yes/No)
1	Is a Neighbourhood Plan subject to preparation and/ or adoption by a national, regional or local authority OR prepared by an authority for adoption through a legislative procedure by Parliament or Government?	A local planning authority has a statutory obligation to adopt or "make" a Neighbourhood Plan once it has successfully gone through the relevant statutory preparation stages, culminating in a local referendum. At this stage, a Neighbourhood Plan becomes part of the statutory development plan for the relevant local authority area. To this extent, the Neighbourhood Planning process is directed by/through a legislative procedure.	Yes
2	Is a Neighbourhood Plan required by legislative, regulatory or administrative provisions?	The preparation of Neighbourhood Plans is not mandatory; i.e. a Town/Parish Council or Neighbourhood Forum can choose whether or not to undertake either of these. However, if the relevant body decides to prepare a Neighbourhood Plan, that Town/ Parish Council or Neighbourhood Forum is required to follow the set regulatory and administrative procedures.	No
3	Is a Neighbourhood Plan prepared for agriculture, forestry, fisheries, energy, industry, transport, waste management, water management, telecommunications, tourism, town and country planning or land use, AND does it set a framework for future development consent of projects in Annexes I and II to the EIA Directive?	A Neighbourhood Plan must relate to town and country, spatial and/or land use planning. Once made, it will form part of the statutory framework ("development plan") for the determination of planning applications. Neighbourhood Plans both, therefore, set specific frameworks for future development consents.	Yes
4	Will a Neighbourhood Plan in view of its likely effect on sites, require an assessment under Article 6 or 7 of the Habitats Directive?	The Neighbourhood Plan will not have any effect on any European Designated site.	No

Page | 18 Submission V5 June 2022



	SEA Assessment Criteria	Commentary	N'hood Plan Outcome (Yes/No)
5	Does a Neighbourhood Plan determine the use of small areas at local level, OR is it a minor modification of an existing plan/ programme?	The Kelbrook and Sough Neighbourhood Plan (KSNP) does allocate sites and does put forward sites for designation as protected Local Green Spaces.	Yes
6	Is a Neighbourhood Plan likely to have a significant effect on the environment?	The Neighbourhood Plan includes design and landscape character policies. The Neighbourhood Plan includes policies to protect the landscape including key views and vistas. All new development will need to take account of the sensitive nature of the surrounding landscape. The Neighbourhood Plan allocates sites as protected local green space in accordance with the criteria in the NPPF. The Neighbourhood Plan seeks to designate a new Character Area in Kelbrook village which could be considered as a future designated Conservation Area working with Pendle Borough Council. The Neighbourhood Plan includes a policy on Green Infrastructure including provision to protect and enhance networks and connections.	No

## 5.2 SEA Screening Stage 1: Conclusions

Would the Kelbrook and Sough Neighbourhood Plan require a SEA?

- The KSNP will not impact on a European Designated site (SPA or SAC).
- The KSNP has allocated sites for development that are not supporting feeding sites outside an SPA.
- The KSNP policies seek to protect a number of key environmental assets, including built heritage, the landscape and local green spaces, some of which are designated for their valuable contribution to biodiversity.
- Based on the Stage 1 screening in Table 1 it is concluded that full SEA is not required.

Page | 19 Submission V5 June 2022



- 5.3 SEA Screening Stage 2: SEA directive Article 3(5) Annex II – Application of Criteria for determining the likely significance of effects of a Neighbourhood Plan
- 5.3.1 The SEA Directive (Article 3(5)) requires the relevant body Kelbrook and Sough Parish Council to: "ensure that plans and programmes [i.e. their Neighbourhood Plan] with likely significant effects on the environment are covered by this Directive".
- 5.3.2 In other words, the proposed scope and/or range of themes, topics and/or policies that a Neighbourhood Plan is intended to cover will form the basis for determining whether a full SEA will be required. Stage 2 of the SEA screening process will determine whether the emerging Neighbourhood Plan would:
  - Only determine the use of small areas at local level i.e. involves minor/ small scale land allocations/ designations, or detailed, locally distinctive design criteria [whereby a full SEA would not be required]; or
  - Be likely to have a significant effect on the environment [whereby a full SEA would be required]?

	SEA Directive (Annex II)	Commentary	Conclusion – significant environmental impact? [Yes/No]
1	Characteristics of th	ne Neighbourhood Plan	
Α	Degree to which this sets a framework for projects and other activities, either with regard to the location, nature, size and operating conditions or by allocating resources	The overarching framework for planning policy is set in the National Planning Policy Framework and Planning Practice Guidance.  Once adopted, the Neighbourhood Plan will form part of the Development Plan and planning applications within the designated area must be determined in accordance with the Neighbourhood Plan Policies.  The KSNP includes policies to protect the landscape including key views and vistas. All new development will need to take account of the sensitive nature of the surrounding landscape.  The KSNP designates sites as protected green space in accordance with the criteria in the NPPF.  The KSNP seeks to designate a new Character Area in Kelbrook village which could be considered as a future designated Conservation Area working with Pendle Borough Council.  The KSNP includes a policy on Green Infrastructure including provision to protect and enhance networks and connections	No

Page | 20 Submission V5 June 2022



	SEA Directive (Annex II)	Commentary	Conclusion – significant environmental impact? [Yes/No]
В	Degree to which this influences other plans and programmes including those in a hierarchy	The KSNP covers an area within the context of Pendle Councils Core Strategy. The KSNP must be in general conformity with the Development Plan in terms of the National Planning Policy Framework and Pendle's Core Strategy which have been subject to full SEA and Sustainability Appraisals.	No
С	Relevance for the integration of environmental considerations in particular with a view to promoting sustainable development	The KSNP will need to be in conformity with Pendle Council's Core Strategy which advocates sustainable development through its development strategy. It is also one of the Basic Conditions of producing a Neighbourhood Plan that it should contribute to the achievement of sustainable development.	No
D	Environmental problems relevant to the Neighbourhood Plan	At this stage it is considered that the Neighbourhood Plan will not introduce any environmental problems, rather it will seek to encourage sensitive development in relation to the environment.	No
E	Relevance for the implementation of Community legislation on the environment (e.g. plans and programmes linked to waste-management or water protection)	Strategies relating to waste disposal or water protection are mostly dealt with by Lancashire County Council. Pendle Borough Council itself has a number of policies in place, relating to waste collection and environmental protection.  Community Plans may identify specific local environmental concerns or issues, but these are generally not issues which could be addressed through a Neighbourhood Plan.	No
2	-	ne effects and of the area likely to be affecte	ed .
F	Probability, duration, frequency and reversibility of any effects	The KSNP relates to specific, small scale issues ensuring that any development coming forward will deliver the maximum local benefits. A Neighbourhood Plan addresses specific local development management issues, complementing the higher level strategic policy framework already established through the adopted Core Strategy and national policies (NPPF). The overall impact of the KSNP will be positive by maximising the positive environmental effects and	No

Page | 21 Submission V5 June 2022



			Sceening Group
	SEA Directive (Annex II)	Commentary	Conclusion – significant environmental impact? [Yes/No]
G	Cumulative nature of any effects	Development of such a magnitude/ quantum to cumulatively lead to effects of such significance that SEA would be required would, by definition, be of a "strategic" nature. Therefore, such development could not be appropriate to be brought forward through a Neighbourhood Plan. It is considered that the effect of the KSNP will be largely beneficial therefore any cumulative impacts will also be beneficial.	No
Н	Transboundary nature of any effects	Neighbourhood Plans are required to relate to discrete administrative areas. By definition, "transboundary" issues are "strategic" matters; therefore beyond the scope of a Neighbourhood Plan. Instead, the Local Plan is the correct forum for addressing any "trans-boundary" issues relating to spatial planning.	No
I	Risks to human health or the environment (e.g. due to accidents)	No significant risks to human health are envisaged through the application of the KSNP.	No
J	Magnitude and spatial extent of the effects (geographical area and size of the population likely to be affected)	The KSNP is applicable only to developments within the designated area.	No
K	Value and vulnerability of the area likely to be affected	The KSNP seeks to conserve a new Character Area in Kelbrook village and seeks to protect other key environmental assets, such as landscape and local green spaces.	No
L	Effects on areas or landscapes which have a recognised national, Community or international protection status	The overall impact of the KSNP will be positive by maximising the positive environmental effects of development and minimising or avoiding negative impacts	No



## 5.4 SEA Screening Stage 2: Conclusions

Would the Kelbrook and Sough Neighbourhood Development Plan require SEA?

- The KSNP will not impact on any European Designated site.
- The KSNP policies seek to protect a number of key environmental assets, including landscape, heritage and local green spaces.
- Based on the Stage 1 screening (Section 5.1) and the Stage 2 screening (Section 5.3) it is concluded that full SEA is not required.

#### 6. Statutory Consultation

- 6.1 The statutory bodies, listed below, have been consulted on the content of this screening report, for their views as to whether a full Strategic Environmental Assessment is required..
  - Natural England
  - Historic England
  - Environment Agency

#### 7. SEA Screening Conclusion

Will a full Strategic Environmental Assessment be required, in accordance with the SEA Directive; i.e. is the proposed Neighbourhood Plan likely to have a significant effect on the environment?

- 7.1 The need to ensure compliance with statutory legislation, including European Union Directives, is one of the major challenges associated with Neighbourhood Planning.
- 7.2 The requirements of the SEA Directive are potentially far-reaching, but many aspects are not applicable in the case of Neighbourhood Plans, given their "non-strategic" locally based context.
- 7.3 The neighbourhood area contains three (3) listed buildings, but a conservation area has not been designated.
- 7.4 There nearest European Site is 3.6km south-east of the neighbourhood area boundary. there are four (4) 'local sites' Biological Heritage Sites (BHS) within the neighbourhood area.
- 7.5 The analysis in this screening report has led to the conclusion that there is no need for the qualifying body to conduct a full:
  - Strategic Environmental Assessment
  - Appropriate Assessment



## Appendix 1

### Description of South Pennine Moors SCA and SPA

Name Name	South	Pennine Moors Phase I & II SAC/SPA
Authority Area(s)	Yorks	ashire County Council, North Yorkshire County Council, West hire Combined Authority Council, Greater Manchester Combined ority, Derbyshire Council
Site Description	The site covers the key moorland blocks of the Southern Pennines from Ilkley Moors in the north to the Peak District in the south. The moorlands are on a rolling dissected plateau formed from rocks of Millstone Grit at altitudes of between 300 and 600 metres and a highpoint of over 630 metres at Kinder Scout. The greater part of the gritstone is overlain by blanket peat with coarse gravely mineral soils occurring only on the lower slopes. The moorlands as a whole support a breeding bird community of national and international importance.	
	SPA	The site is the largest unenclosed moorland within West Yorkshire and contains the most diverse and extensive examples of upland plant communities in the county. Extensive areas of blanket bog occur on the upland plateaux and are punctuated by species rich acidic flushes and mires. There are also wet and dry heaths and acid grasslands.
Qualifying features	SAC	The site hosts the following habitats listed under Annex I of article 4(4) of the Directive (92/43/EEC):  Blanket bogs European dry heaths North Atlantic wet heaths with <i>Erica tatralix</i> (wet heathland with cross-leaved heath) Old Sessile Oak woods with <i>Ilex</i> and <i>Blechnum</i> in the British Isles (western acidic Oak woodland) Transition mires and quaking bogs (very wet mires often identified by an unstable 'quaking' surface).
	SPA	The mosaic of habitats supports a moorland breeding bird assemblage which, because of the range of species and number of breeding birds it contains, is of regional and national importance. The qualifying individual species are:  • Merlin (Falco columbarius) • Golden Plover (Pluvialis apricaria) • Short-eared Owl (Asio flammeus)  The qualifying breeding bird assemblage is made up of:  • Golden Plover (Pluvialis apricaria) • Common Sandpiper (Actitis hypoleucos) • Dunlin (Calidris alpina schinzii) • Twite (Carduelis flavirostris) • Snipe (Gallinago gallinago)



		<ul> <li>Curlew (Numenius arquata)</li> <li>Wheatear (Oenanthe oenanthe)</li> <li>Whinchat (Saxicola rubetra)</li> <li>Redshank (Tringa tetanus)</li> <li>Ring Ouzel (Turdus torquatus)</li> <li>Lapwing (Vanellus vanellus)</li> <li>Short-eared Owl (Asio flammeus)</li> </ul>
		The SPA is the only UK site where Twite breed.
Non-qualifying species of interest		
Unit site	SAC	64,983.13ha
	SPA	66,264.98ha
<b>Vulnerabilities</b>	approshes sheep by the Press throu popul	enance of the eco-systems on which the birds depend relies on opriate grazing levels and burning regimes and overgrazing by to is a key pressure. Management of grazing is further complicated to presence of a large number of commons within the SPA. Sources outside the site, in particular the loss of bird feeding areas gh agricultural intensification, increase the vulnerability of the bird actions. Status of units within the Pendle boundary is Unfavourable vering as assessed by Natural England (compiled July 2020).
Conservation Objectives	SAC	<ul> <li>To maintain the current extent of blanket bog habitats.</li> <li>For there to be no loss of ancient semi natural woodland stands.</li> <li>To maintain the current extent of dry heath habitats.</li> <li>To maintain the current extent of wet heath habitats.</li> </ul>
	SPA	To maintain the mosaic of upland habitats including acid grassland, bog, bracken, heathlands, fen, rivers and streams. The extent of these habitats should be maintained unless loss is as a result of restoration to another notified habitat type.



## Appendix 2

## Analysis of Likely Effects on South Pennine Moors SCA and SPA

KSNP	Likely Significant Effects due to KSNP?	Possible effects in combination with other plans and/or projects	Conclusion
Loss of supporting feeding sites outside of SPA  Policies in the KSNP with possible implications:  KS HOU 1 KS HOU 2	None. The plan proposals do not affect supporting feeding sites outside the SPA.  Policy KS HOU1 allocates a brownfield site (previously developed land) within Kelbrook.  Policy KS HOU 2 KSNP allocates a small greenfield site for up to 10 homes at Cob Lane. This is 5.6 km north-west of the boundary of the European Site, but environmental assessments accompanying the planning applications for development at this location reveal that there is no evidence of protected species feeding on this agricultural field.	No. The Trawden Forest neighbourhood Plan and the Local Plans for Pendle and neighbouring authorities have policies to protect European sites and priority habitats outside them that may serve as feeding sites.	No likely significant effects (LSE).
Inappropriate management	None. The KSNP plan proposals will not affect the management of the European site.	No.	No LSE.



KSNP	Likely Significant Effects due to KSNP?	Possible effects in combination with other plans and/or projects	Conclusion
Changes in hydrology and water quality	None. The neighbourhood area is not within the same catchment. Policies in the KSNP will not affect the hydrology or water quality of the European site.	No. Policy ENV7 in the Pendle Local Plan encourages sustainable drainage systems and natural flood prevention.  The United Utilities Water Resources Management Plan (2019) states that any water supply shortages can be managed by addressing leakages, managing demand, and securing enhancements in the efficient use of water.	No LSE
Pet predation  Policies in the KSNP with possible implications:  KS HOU 1 KS HOU 2	None. The housing allocations are small in scale and either within, or adjacent to, an existing settlement.  Greenspace improvements promoted through Policy KS ENV1 will also help to deflect visitors looking to exercise their pets away from the SPA.	No.	No LSE
Recreation – Disturbance of ground nesting birds  Policies in the KSNP with possible implications:	None. The housing allocations are small in scale. Although Cob Lane (KS HOU 2) is within 5.6 km of the European Site linked trips are unlikely due to the intervening topography (walking) and pattern of the road network (car).	No. Natural England has drawn-up Impact Risk Zones to ensure that mitigation measures, where necessary, are proportionate:  Zone 1 - a 400m exclusion zone around the SPA and SAC where only exceptional development	No LSE.



KSNP	Likely Significant Effects due to KSNP?	Possible effects in combination with other plans and/or projects	Conclusion
• KS HOU 1 • KS HOU 2 • KS TOUR	The two 'honey pot' locations within the South Pennine Moors, which are readily accessible by car - Wycoller Village and the Coldwell Inn - are more distant and relatively small in scale limiting the number of visitors they can receive.	will be permitted to mitigate urban edge effects  • Zone 2 - a 2.5km zone within which important foraging areas outside the SPA will be protected  • Zone 3 - a 7km zone within which residential developments contribute to greenspace improvements that deflect visitors away from the SPA (and avoid effects), the implementation of onsite access management measures and a programme of habitat management and monitoring  Bradford, Kirklees and Craven have taken recreational pressure into account within their Local Plans. It is expected that other authorities updating their Local Plans will include similar policies.	
Renewable energy developments causing bird mortality/injury.	None. The KSNP does not address this matter.	None. Local Plan Policy ENV3 of prevents the development of wind turbines in unsuitable locations.  Draft Policy SDP9 prevents development within the three Impact risk Zones, with sufficient	No LSE.



KSNP	Likely Significant Effects due to KSNP?	Possible effects in combination with other plans and/or projects	Conclusion
		mitigation required except where an exemption applies.  Similar policies are included in the Local Plans of neighbouring authorities.	
Eutrophication of wet and dry heaths due to air pollution associated with the following policies:  Policies in the KSNP with possible implications:  KS HOU 1 KS HOU 2 KS TOUR	None. There are no A class roads within 200m of the European Sites in the Borough.	None. Work carried out by Craven District Council demonstrates that it is unlikely that air pollution is likely to have a significant effect on European Sites.  In Pendle Levels of NO <sub>x</sub> are well below critical levels for the latest available records (2013-15). Policies in the Pendle Local Plan require developments to minimise pollutant emissions. The most likely source of air pollution is from traffic and there are A class roads within 200m of the European Site.	No LSE.